

China's 9-dashed Lines

The root cause of the South China Sea dispute is China's 9-dashed lines claim, which gobbles up large swathes of the Exclusive Economic Zones (EEZs) of the Philippines, Vietnam, Malaysia, Brunei and Indonesia.

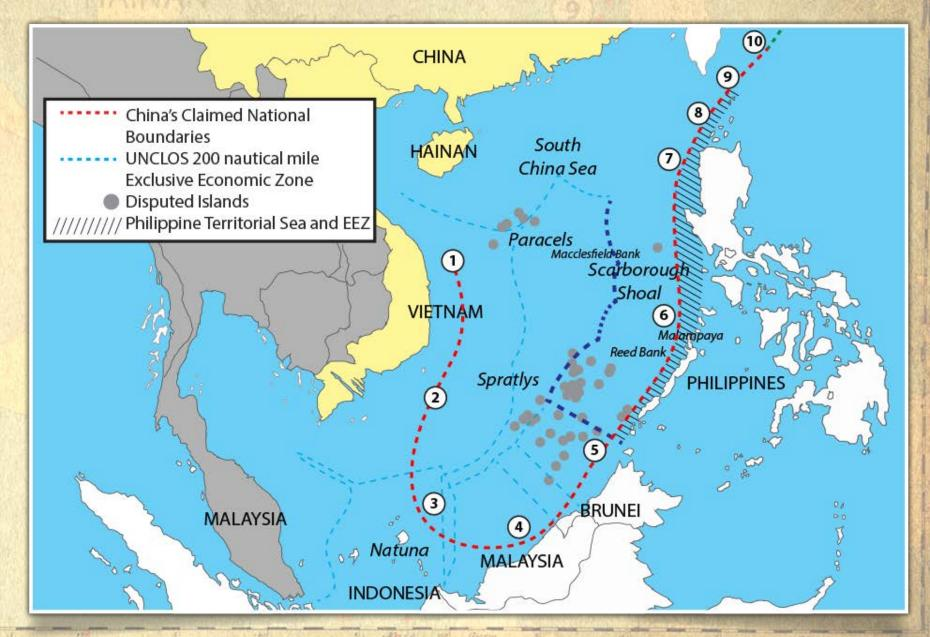
Half of the world's seaborne trade passes through the South China Sea, valued at US\$5.3 trillion annually.

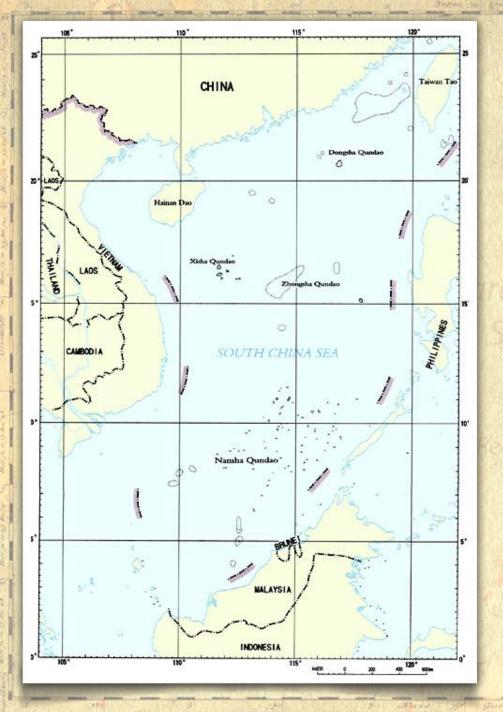
The South China Sea dispute has the potential to overturn the United Nations Convention on the Law of the Sea (UNCLOS)*, the constitution for the oceans and seas of our planet.

For the Philippines, what is a stake is 80% of its EEZ in the South China Sea - either the Philippines keeps it, or loses it to China.

*One-hundred sixty-six countries, plus the European Union, are parties to UNCLOS. Party-states to UNCLOS comprise 86% of the total 193 UN member-states.

China's new "national boundaries" under the 9-dashed lines



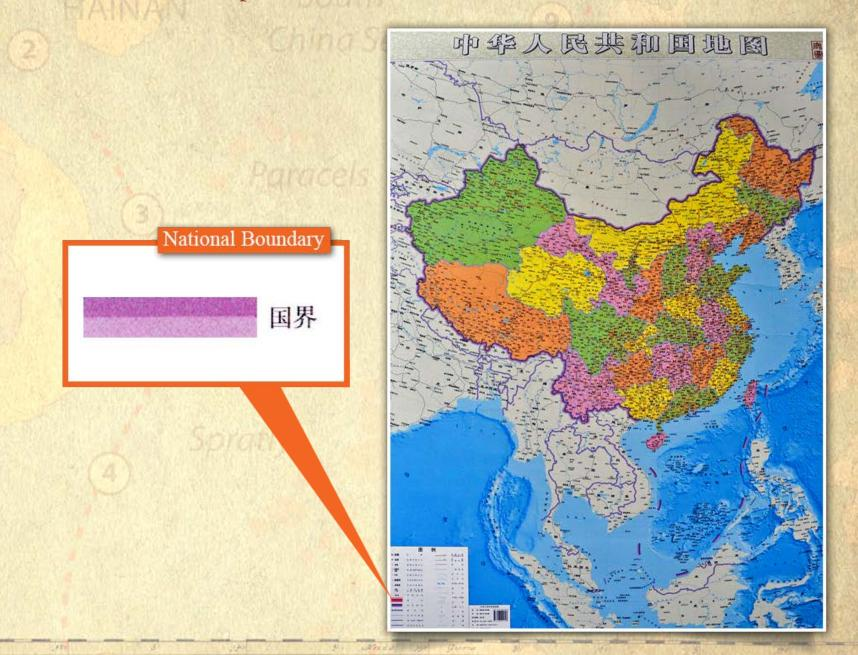


Nine-dashed Lines Map Submitted by China to UN in 2009

China did not explain the legal basis for the dashes. The dashes had no fixed coordinates. In 2013, China released a new map of China, adding a 10th dash on the eastern side of Taiwan. In its 2013 map, China claims the 10 dashed lines are its "national boundaries" without again explaining the legal basis or giving the fixed coordinates for the dashes. The 2013 China map was published by SinoMaps Press, under the jurisdiction of China's State Bureau of Surveying and Mapping. This means the 2013 Map is an official Chinese government map.

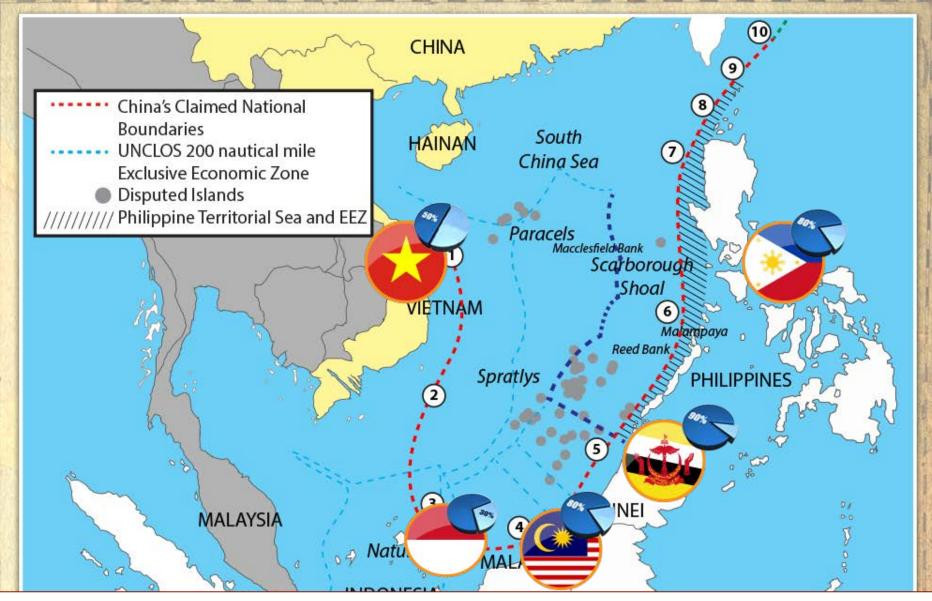
In its Note Verbale of June 7, 2013 to China, the Philippines stated it "strongly objects to the indication that the nine-dash lines are China's national boundaries in the West Philippine Sea/South China Sea."

China's 2013 Map with 10-dashed Lines as "National Boundaries"



What is the Effect of China's "National Boundaries" under the 9-dashed Lines?

The Philippines loses about 80% of its EEZ facing the West Philippine Sea, including the entire Reed Bank and part of the Malampaya gas field. Malaysia loses also about 80% of its EEZ in Sabah and Sarawak facing the South China Sea, as well as most of its active gas and oil fields in the same area. Vietnam loses about 50% of its total EEZ. Brunei loses about 90% of its total EEZ. Indonesia loses about 30% of its EEZ facing the South China Sea in Natuna Islands, whose surrounding waters comprise the largest gas field in Southeast Asia.



Chinese coast guard vessels have prevented Philippine-commissioned ships from undertaking oil and gas surveys in the Reed Bank, which is entirely within the Philippines' EEZ. The 9-dashed lines cut through Malampaya, the Philippines' largest operating gas field which supplies 40% of the energy requirement of Luzon. Malampaya will run out of gas in 10-12 years.

China's new "national boundaries" under the 9-dashed lines



The Philippines will be left with a sliver of waters as its territorial sea and EEZ. The Philippines and China will have a very long common sea border from Balabac Island in southern Palawan to Yamin Island in northern Batanes. The dashed lines are just 64 KMs from Balabac Island, 70 KMs from the coast of Burgos, Ilocos Norte, and 44 KMs from Yamin Island.

What is the dispute in the South China Sea?

There is a territorial dispute that is rooted in conflicting territorial claims over islands, rocks, and reefs above water at high tide.

There is also a maritime dispute that is rooted in conflicting maritime claims over maritime zones.

The dispute involves six countries bordering the South China Sea: China, Vietnam, the Philippines, Malaysia, Brunei and Indonesia. Indonesia is involved only in the maritime dispute. All the disputant states are parties to UNCLOS.

China's 9-dashed lines claim, through which China is aggressively asserting "indisputable sovereignty" to all the islands and waters enclosed by the lines, is the main driver of the South China Sea dispute.

China's 9-dashed lines claim encloses 85.7% of the entire South China Sea. This is equivalent to 3 million square kilometers out of the 3.5 million square kilometers surface area of the South China Sea.

James Shoal - China's "Southernmost" Border



China claims James Shoal as its southernmost border. James Shoal is fully submerged at 22 meters below the water surface, and is situated more than 950 NM from Hainan Island and more than 400 NM from Itu Aba. Under international law, a state's border must either be a land territory, a river, or a territorial seawhich are all subject to its full sovereignty.

A state cannot appropriate as its sovereign territory a fully submerged area beyond its territorial sea. James Shoal is 80 KM from Malaysia's coast in Bintulu, Sarawak, within Malaysia's EEZ.

Chinese Sovereignty Oath-Taking Ceremony at James Shoal in January 2014



A Chinese taskforce composed of three warships from the South China Sea Fleet of the Navy of the Chinese People's Liberation Army (PLAN) held a sovereignty oath-swearing ceremony on January 26, 2014 in the waters of James (Zengmu) Shoal off the coast of Sarawak, Borneo in the South China Sea. The Singapore *Straits Times* quoted China's Foreign Ministry spokesman Qin Gang that Malaysia did not lodged any protest to China.. Photo: Xinhua

Malaysian National Security Minister Shahidan Kassim posted on Facebook last June 4, 2015 the location map of Luconia Shoals, 54 NM from Sarawak, with this statement: "This small island is not a disputed territory but the foreign ship which came here has intruded into our national waters."

Shahidan revealed that the Malaysian Navy has deployed ships one nautical mile distance from the Chinese ship to monitor it. Shahidan announced that Malaysia would lodge a formal protest against China, effectively assailing the validity of China's 9-dashed lines claim. Shahidan also revealed that Malaysia has been protesting for years now, without publicizing it, China's almost daily incursions on Malaysian waters.



Luconia Shoals, covering 100 square miles, are one of the largest reef formations in the South China Sea. Luconia Shoals, with a high tide feature, are rich in oil and gas.

Chines Vessel Anchored at Luconia Shoals for Two Years Now



Photo shows the China Coast Guard vessel, which has been anchored in Gugusan Beting Patinggi Ali for about two years.

Luconia Shoals are 54 NM from the coast of Sarawak, Borneo. This Chinese vessel has been anchored at Luconia Shoals since April 2013. Photo from *Borneo Post Online*, June 5, 2015, http://www.theborneopost.com/2015/06/03/china-coast-guard-vessel-found-at-luconia-shoals/

China's Continuing Mass Production of Warships

China is mass-producing warships at a faster rate than any other country in world history during peacetime.

According to the U.S. Office of Naval Intelligence, "During 2014 alone, more than 60 naval ships and craft were laid down, launched, or commissioned, with a similar number expected through the end of 2015."

Type 052D Chinese Guided Missile Destroyers



The 3rd generation Type 052D guided missile destroyer on the left was launched in 2014. The other two will be launched in 2015. There are five other Type 052Ds under construction. The Type 052D has 64 vertical launched cells, each with 1 to 4 missiles. It carries the YJ-12 anti-ship missile with 400 KM range. China plans to deploy 10 Type 052D destroyers. China has already 6 Type 051 and Type 052A/B/C destroyers.

Type 54A Chinese Frigate Commissioned in January 2015



China has 15 Type 054 frigates, the largest number of any class of China's warships. Five more Type 054 frigates are in production. A newer class of frigate, the Type 056, is under final development. China plans to produce 40 Type 056 frigates.

China's Type 056 Corvette



China launched its 25th Type 056 Corvette last March 19, 2015, out of a total planned 40-Type 056 Corvette fleet. The PLA Navy believes that it can control the South China Sea with 20 of these Corvettes.

China's New Type 093G Nuclear-Powered Attack Submarine



The China Daily reported on 3 April 2015 that China has completed and will soon launch three (3) Type 093G nuclear-powered attack submarines. Unlike its predecessors, the Type 093G has a vertical launching system to fire supersonic anti-ship missiles with 300 KM range, speeding to Mach 3 at 40 KMs from the target. The strategic force of the PLA navy now has four nuclear-powered Type 094 ballistic missile submarines, three older Type 093 nuclear-powered attack submarines with tube-launched anti-ship missiles, three Type 093G nuclear-powered attack submarine, and three Type 091 nuclear-powered attack submarines. China has the largest conventional submarine force in the world, totaling more than 60 boats.

China's First Aircraft Carrier - Liaoning



China plans to build three more aircraft carriers, with one already under construction.

China's New Type 904A Supply Ship



China is building several supply ships to service its outposts in the Paracels and the Spratlys. The new Type 904A supply ship, at 15,000 tons, has a helipad and storage for one Z-8 heavy transport helicopter, ideal for supplying offshore islands. China has already deployed one Type 904A supply ship.

China's Type 903A Long Distance Supply Ship



This is China's bigger supply ship at 23,000 tons. This year China launched its 5th and bigger Type 903A supply ship, nicknamed the "Super Nanny." These are the supply ships China deploys for long distance operations, like the operations in the Gulf of Aden.

China's Second Navy - The Coast Guard



China will deploy this year a 10,000-ton coast guard vessel, the world's largest blue water coast guard vessel. A second 10,000-ton sister ship is under construction. China has more coast guard vessels than Japan, Vietnam, Indonesia, Malaysia and the Philippines combined. China's Coast Guard is the largest blue water coast guard fleet in the world.

China's new "national boundaries" under the 9-dashed lines



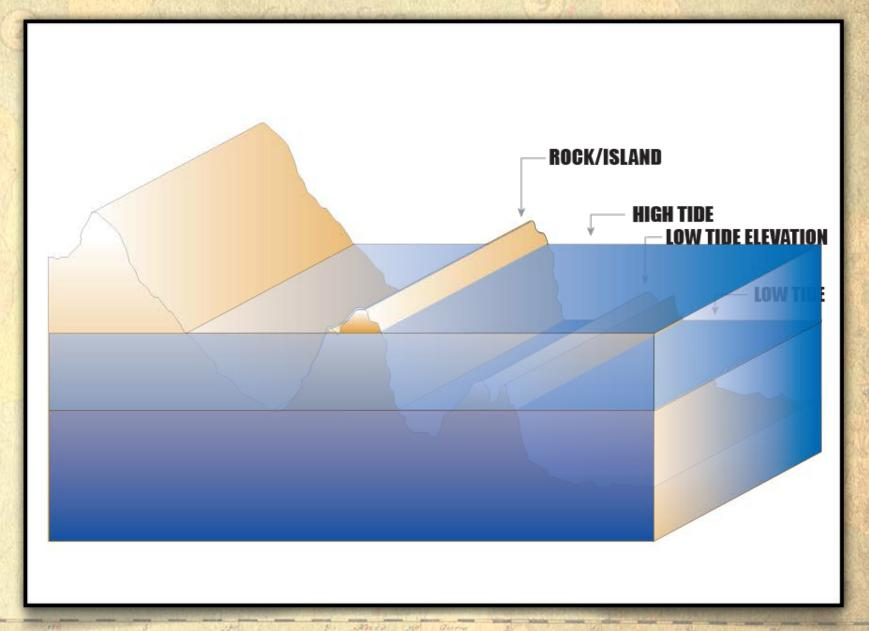
Under its 2015 "China Military Strategy," China will shift from "offshore waters defense" to the combined "offshore waters defense" and "open seas protection." The CMS states: "The traditional mentality that land outweighs the sea must be abandoned, and great importance has to be attached to managing the seas and oceans and protecting maritime rights and interests."

Low-Tide Elevation (LTE)

A Low-Tide Elevation (LTE) is a naturally formed area of land (rock, reef, atoll or sandbar) surrounded by water, above water at low tide but submerged at high tide.

An LTE is part of the submerged continental shelf. An LTE is not land or territory, and has no territorial sea or territorial airspace (Art. 13, UNCLOS). An LTE beyond the territorial sea is not subject to appropriation by any State (Nicaragua v. Colombia, ICJ, 2012).

Low Tide Elevation vs. Rock/Island



Is the Philippine arbitration case against China a *territorial* or a *maritime* dispute, or both?

The Philippine arbitration case against China is not a territorial dispute but solely a maritime dispute involving the interpretation or application of UNCLOS:

1. Whether China's 9-dashed lines, which are not measured from land (and thus not part of China's TS, EEZ or CS), can encroach on the 200 NM EEZ of the Philippines;

2. Whether certain geologic features, namely Mischief Reef, Second Thomas Shoal, and Johnson South Reef, all within the Philippines EEZ, are LTEs and therefore form part of the submerged continental shelf of the Philippines and as such are under Philippine jurisdiction; and whether Subi Reef, outside the Philippines' EEZ but within its continental shelf, is an LTE generating no maritime entitlements;

3. Whether certain geologic features, namely Gaven Reef* and McKennan Reef** (including Hughes Reef), are low-tide elevations which generate no maritime entitlements of their own, but their lowwater line may be used to determine the baseline from which the territorial sea of Namyit Island and Sin Cowe Island, respectively, may be measured.

^{* 6.3} NM from Namyit Island

^{** 3.5} NM from Sin Cowe Island

4. Whether certain geologic features, namely, Fiery Cross Reef and Cuarteron Reef, outside the Philippines' EEZ but within its continental shelf, are mere rocks above water at high tide that generate no EEZ;

5. Whether Scarborough Shoal, whatever state owns it, is entitled to only a 12 NM territorial sea or also to a 200 NM EEZ.

All these disputes are maritime disputes involving the interpretation or application of UNCLOS.

The Philippines is **not** asking the tribunal to rule what state owns certain islands, or rocks above water at high tide.

The Philippines is asking the tribunal to rule what is the extent of the maritime entitlements (0, 12, or 200 NM) of certain islands or rocks, regardless of what state owns them; and whether certain geologic features are LTEs or not. All these are maritime disputes.

China's Reclamations in the Spratlys

China has on-going reclamations on seven (7) reefs, Fiery Cross Reef, Cuarteron Reef, Gaven Reef, Johnson South Reef, McKennan Reef, Mischief Reef and Subi Reef. These are all the reefs China occupies.

China has explained: "The primary purpose of these activities is to improve the working and living conditions of personnel stationed there, to better fulfill our international obligations concerning maritime search and rescue, disaster prevention, and mitigation, and to enable China to provide better services to vessels from China, her neighbors, and other countries sailing in the South China Sea."*

^{*}Statement of Wang Min, China's deputy permanent representative to the United Nations.

The Spokeswoman, however, added that the reclamations would also be used for China's military defense. As the Chinese envoy to the U.S. Ambassador Cui Tankai explained, "Of course, there will be military facilities."

This is similar to China's explanation in 1995 that it occupied Mischief Reef to provide a "shelter" to its fishermen, which later turned out to be a military garrison. China is now reclaiming Mischief Reef and turning it into a 500-hectare military facility.

Fiery Cross (Kagitingan) Reef Pre-Reclamation 2012



Fiery Cross Reef is about 1 meter above water at high tide. It is just outside the Philippines' EEZ but within its continental shelf.

Fiery Cross Reef January 28, 2015



Seven (7) cutter suction dredgers and seven (7) cargo/supply vessels at Kagitingan (Fiery Cross Reef

Altitude: 5,000 feet Lat/long: n 09° 35' 51.60" e 112° 55' 47.51" 28 January 2015



Chinese Reclamation on Fiery Cross (Kagitingan) Reef April 17, 2015



China's Planned Air and Naval Base on Fiery Cross Reef

Source: China State Shipbuilding Corporation



One of the reclamation projects of China will be an airbase with a seaport, expected to be completed in 2015. The airbase, with a 3,000 meter runway, will be in a 200-hectare reclamation on Fiery Cross Reef. This reclamation will be larger than the combined area of the 12 largest islands in the Spratlys, and twice the area of Diego Garcia Island, the U.S. airbase in the Indian Ocean.



China's J-16 Fighter-Bomber with 3,900 KM Range



The J-16's combat range covers the entire Philippines, Borneo and the Natuna Islands.

China's Strategic Bomber H-6K with 7,000 KM Range



The H-6K can carry under its wing pylons six conventional or nuclear armed CJ-10A cruise missiles with 2,200 KM range. Although the H-6 was first domestically produced in 1968, this upgraded version, using composite materials, modern avionics and a powerful radar, first entered service only in October 2009.

Johnson South (Mabini) Reef Pre-Reclamation



Johnson South Reef is an LTE within the Philippines' EEZ. [Note: Chinese, Philippine and other countries' nautical charts designate this as an LTE. Only the U.S. nautical chart designates this as a high tide feature.]

Johnson South (Mabini) Reef May 9, 2015



An LTE, which has no territorial sea, remains an LTE without a territorial sea despite reclamations that raise the LTE above water at high tide. Reclamations cannot convert an LTE into an island. In 1988, Chinese naval forces forcibly dislodged the Vietnamese soldiers guarding this LTE. Over 77 Vietnamese soldiers died in the battle. Johnson South Reef is within the Philippines' EEZ.

McKennan (Chigua) Reef Pre-Reclamation



McKennan Reef is an LTE within the Philippines' EEZ. It is within 12 NM of Sin Cowe Island.

McKennan (Chigua) Reef May 5, 2015




Gaven Reef at Start of Reclamation 2014



Gaven Reef is outside of the Philippines' EEZ but within its continental shelf. Gaven Reef is an LTE within 12 NM of Namyit Island.

Gaven Reef May 9, 2015



Cuarteron (Calderon) Reef Pre-Reclamation



Cuarteron Reef is outside the Philippines' EEZ but within its continental shelf. It is above water at high tide.

Cuarteron Reef May 7, 2015



Subi Reef Pre-Reclamation



Subi Reef is an LTE outside of the Philippines' EEZ but within its continental shelf.

Subi Reef May 6, 2015

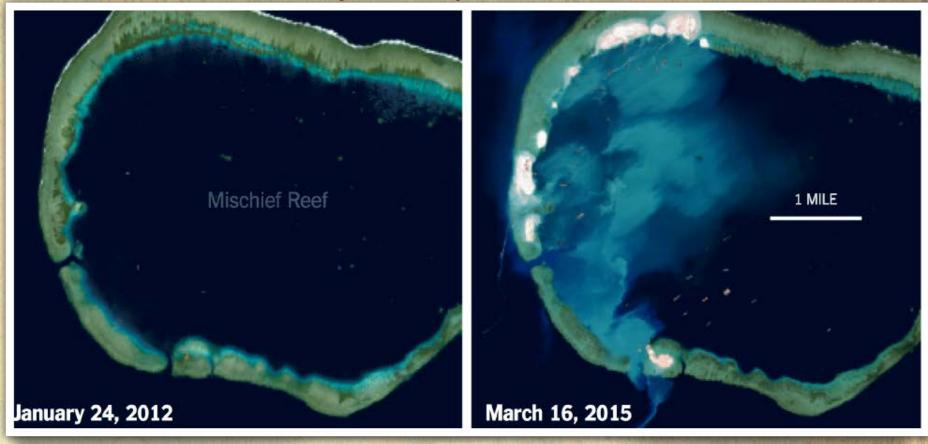


Mischief (Panganiban) Reef Pre-Reclamation



Mischief Reef is an LTE within the Philippines' EEZ.

Mischief Reef, January 2012 and March 2015



China's reclamation along the left side of the reef's ring is about 9 KMs in length. If China closes the edge of the upper reclamation and the edge of the lower reclamation running about 3.5 KM, the total reclaimed area can reach at least 500 hectares. This area is more than enough for an air and naval base, plus a garrison for thousands of marines. (Image from Center for Strategic and International Studies via Digital Globe)

Mischief Reef May 11, 2015



China's reclamation on Mischief Reef, May 11, 2015 (Ritchie B. Tongo, Pool Photo via AP).

Mischief Reef and Palawan, 125 NM Distance



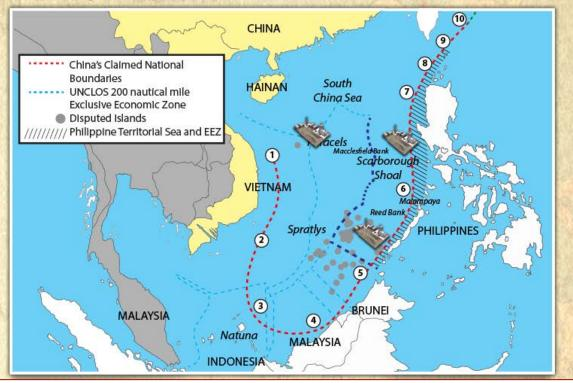
Mischief Reef is an LTE that is 125 NM from Palawan, well within the 200 NM EEZ of the Philippines. As an LTE, Mischief Reef is part of the submerged continental shelf of the Philippines. With an air and naval base in Mischief Reef between Palawan and all the Philippine-occupied islands in the Spratlys, China can block Philippine ships re-supplying Philippine-occupied islands in the Spratlys.

China's New Airbase on Woody Island, the Paracels



Woody Island has an area of 213 hectares. It has a a 2,700 meter runaway that can handle all of China's 4th generation fighter aircraft as well as the H-6K strategic bomber.

China's Creeping Expansion in the SCS from 1946 to 2015



Before World War II, China's southernmost defense perimeter was Hainan Island. Right after the war, China took over the Amphitrite Group of the Paracels after the departure of the Japanese, moving China's defense perimeter southward. In 1974, China forcibly dislodged the South Vietnamese from the Crescent Group of the Paracels, expanding China's defense perimeter further south. In 1988, China forcibly evicted Vietnam from Johnson South Reef, moving China's southernmost defense perimeter to the Spratlys. In 1995, China seized Mischief Reef from the Philippines, just 125 NM from Palawan. In 2012, China seized Scarborough Shoal from the Philippines, just 124 NM from Luzon. In 2013, China seized Luconia Shoal from Malaysia, just 50 NM from Sarawak's coast. In 2014-15, China started reclaiming rocks and submerged areas in the Spratlys to build air and naval bases. China announced in June 2015 that it would conduct regular air-sea military drills in the Bashi Channel between the Philippines and Taiwan. For 21 consecutive years now, China's defense spending has grown by double-digit increments.

Mischief Reef - A 30-Million Year Work of Nature



It takes 30 million years for the reefs of an atoll like Mischief Reef to form. Reefs are the breeding ground of fish. In the Spratlys, the eggs spawned by the fish are carried by currents as far away as Indonesia. Once the sand supporting the reefs are removed, the reefs collapse. Reefs need clear waters to grow. Reclamations make the waters turbid, unhealthy for both reefs and fish. China is reclaiming on seven (7) reefs in the Spratlys. The coral reefs in the South China Sea comprise 34% of the world's total coral reefs, despite the South China Sea occupying only 2.5% of world's total ocean and sea surface.

Protect and Preserve the Marine Environment

Article 192 of UNCLOS mandates, "States have the obligation to protect and preserve the marine environment."

China's massive and wanton reclamation in the Spratlys is destroying the marine environment.

Article 290 of UNCLOS the "tribunal may prescribe any provisional measures which it considers appropriate under the circumstances to preserve the respective rights of the parties to the dispute or to prevent serious harm to the marine environment, pending the final decision."

Duty to Consult in Semi-Enclosed Sea

The South China Sea is a semi-enclosed sea because its waters primarily (80%) consist of territorial and EEZ waters (Article 122, UNCLOS).

Article 123 of UNCLOS requires coastal states in semienclosed states to "cooperate with each other in the exercise of their rights and in the performance of their duties under this Convention xxx with respect to the protection and preservation of the marine environment."

China reclaimed seven geologic features in the Spratlys, destroying their reefs, without notifying, consulting or cooperating other coastal states.

Who can create artificial islands, or erect structures on LTEs, in the EEZ or CS?

Only the adjacent coastal state has the right to create artificial islands, or erect structures on LTEs, within its EEZ or CS (Arts. 60 & 80, UNCLOS). Thus, such artificial islands or structures put up by other states within the EEZ or CS of a coastal state are illegal under UNCLOS.

Thus, Article 60, Part VI of UNCLOS, on "Artificial islands, installations and structures in the exclusive economic zone," states:

- "1. In the exclusive economic zone, the coastal State shall have the exclusive right to construct and to authorize and regulate the construction, operation and use of:
 - (a) artificial islands;
 - (b) installations and structures for the purposes provided in Article 56 (exploitation of non-living resources in the seabed, marine scientific research, protection and preservation of marine environment) and other economic purposes;
 - (c) xxx."
- "2. The coastal state shall have exclusive jurisdiction over such artificial islands, installations and structures, including jurisdiction with regard to customs, fiscal, health safety and immigration laws and regulations."

Article 80, Part VI of UNCLOS, on "Artificial islands, installations and structures on the continental shelf," states:

"Article 60 applies mutatis mutandi to artificial islands, installations and structures on the continental shelf."

Clearly, China's reclamations on LTEs in the EEZ and continental shelf of the Philippines violate UNCLOS and are thus illegal under international law.

China Cannot Invoke Freedom of the High Seas To Create Islands in High Seas

Article 87, Part VII
Freedom of the high seas

- 1. The high seas are open to all States, whether coastal or land-locked. Freedom of the high seas is exercised under the conditions laid down by this Convention and by other rules of international law. It comprises, *inter alia*, both for coastal and land-locked States:
 - (a) xxx

XXX

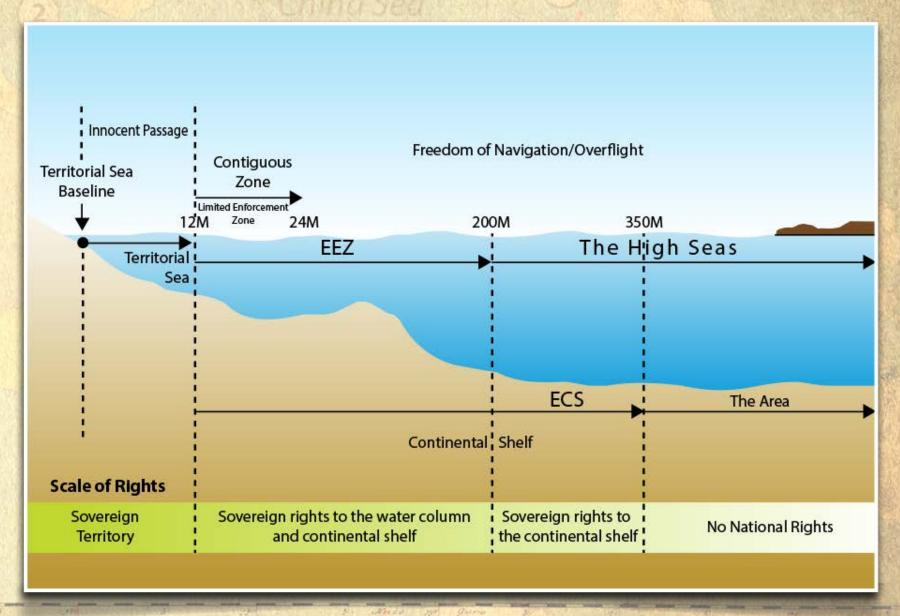
(d) freedom to construct artificial islands and other installations permitted under international law, subject to Part VI; [Note: referring to Art. 80, Part VI]

xxx.

Article 87(d) applies only if a coastal state cannot claim a continental shelf beyond its EEZ because there is no natural prolongation of its continental shelf from its land mass.

Even then, any artificial island or installation erected on the high seas must be for peaceful purposes only (non-military) because Article 88 of UNCLOS mandates that "the high seas shall be reserved for peaceful purposes."

Maritime Zones under UNCLOS



Do LTEs and artificial islands acquire a maritime zone if by reclamation they are raised above water at high tide?

No. UNCLOS defines an island as a "naturally formed" area of land, surrounded by water, and above water at high tide. (Art. 121, UNCLOS)

Article 60(8) of UNCLOS provides:

"8. Artificial islands, installations and structures do not possess the status of islands. They have no territorial sea of their own, and their presence does not affect the delimitation of the territorial sea, the exclusive economic zone, or the continental shelf."

Artificial islands reclaimed from LTEs or submerged areas beyond the territorial sea are not land or island territory, and thus do not have territorial sea or territorial airspace.

Artificial islands reclaimed from LTEs beyond the territorial sea, such as Mischief Reef, Johnson South Reef and Subi Reef:

- 1. Are not islands or rocks above water at high tide;
- 2. Do not have a territorial sea;
- 3. Do not have territorial airspace;
- 4. Do not have EEZ or CS;
- 5. If illegally erected (as China has done), do not even have a 500-meter safety zone.

A reclamation on a rock above water at high tide, such as Fiery Cross Reef or Cuarteron Reef, is an expansion of insular land territory. A rock above water at high tide is a land territory that generates –

- 1. 12 NM territorial sea; and
- 2. Territorial airspace above such land territory and its territorial sea.

A reclamation on a rock above water at high tide is valid under UNCLOS.

Chinese Reclamations vs. Philippine & Vietnamese Reclamations

A state cannot be faulted for reclaiming on its own sovereign territory - and a rock above water at high tide is sovereign territory with a territorial sea and territorial airspace. However, a state doing such reclamation must not destroy or needlessly harm the marine environment.

On the other hand, a state that reclaims on LTEs within the EEZ or CS of another state violates UNCLOS.

Pending resolution of the territorial dispute, China cannot be faulted for its reclamations on rocks above water at high tide, except for the massive destruction of the coral reefs. However, China's reclamations on LTEs within the Philippines' EEZ or CS clealry violate UNCLOS.

The Philippines and Vietnam have reclaimed only on real islands permanently above water, and they cannot be faulted for such reclamations as they conform with UNCLOS. The Philippines and Vietnam have not reclaimed on LTEs.

Reclamations Tamper with the Evidence

How can the Philippines establish before the Tribunal that Mischief Reef, Gaven Reef, Subi Reef and McKennan Reef are LTEs when China has already covered them with sand and these geologic features are now permanently above water at high tide?

The Philippines can show that China's own nautical charts prior to the reclamations designate these four geologic features as LTEs, just like Philippine nautical charts. The nautical charts of other countries, such as those of the United Kingdom, the United States, Japan, Russia and Vietnam are unanimous in their designations of these geologic features as LTEs.

Can a state claim historic rights to maritime zones?

Historic rights or historic title cannot be invoked to claim EEZs or CSs. The creation of the EEZ under UNCLOS, with "sovereign rights" (supreme rights) granted to the adjacent coastal state, extinguished all historic rights or claims by other states to the EEZ of a coastal state. The word "exclusive" in the term EEZ means the economic exploitation of the zone is exclusive to the adjacent coastal state. No one may exploit the natural resources in the EEZ without the express consent of the coastal state (Art. 77[3], UNCLOS).

Is there legal basis under international law to China's 9-dashed lines claim?

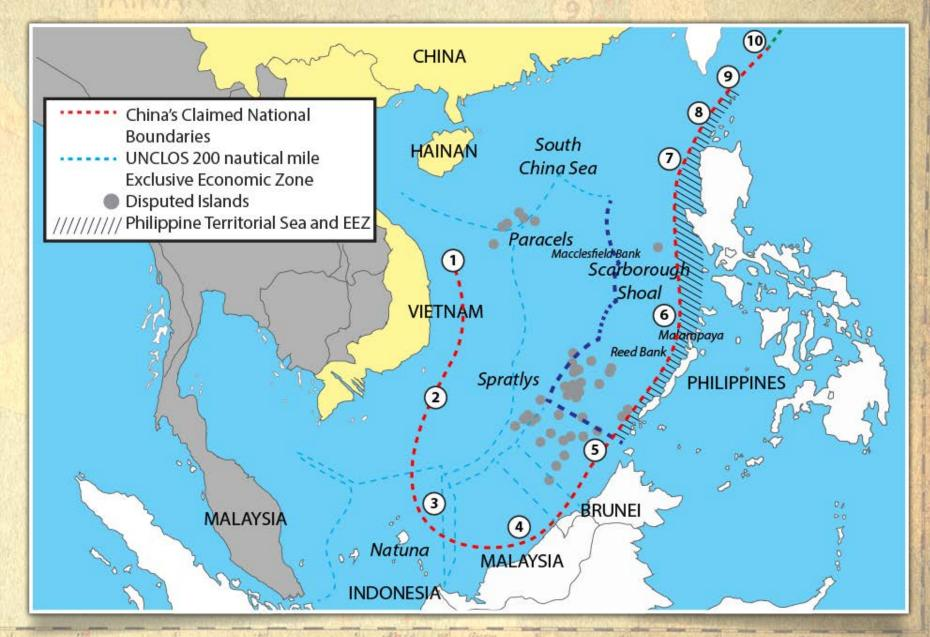
There is no legal basis whatsoever. The wellentrenched doctrine in the law of the sea is that "the land dominates the sea." This means that for nonarchipelagic states like China, all maritime zones must be "measured from baselines" "along the coast" of continental land, island or rock (Arts. 3, 57 & 76, UNCLOS). China's 9-dashed lines are not measured from baselines along its coast, and thus do not comply with the basic requirement under UNCLOS for validly drawing maritime zones.

The high seas have always been part of the global commons, whether before or after UNCLOS. The high seas could not be subject to sovereignty by any state, whether before or after UNCLOS.

UNCLOS declares: "The high seas are open to all states, whether coastal or land-locked. Freedom of the high seas xxx comprises, *inter alia*, xxx freedom of fishing" (Art. 87, UNCLOS).

UNCLOS declares: "No state may validly purport to subject any part of the high seas to its sovereignty" (Art. 89, UNCLOS).

China's new "national boundaries" under the 9-dashed lines



Waters Hainan Claims under its Administration



The enclosed waters under Hainan's administration comprise 2 million square kilometers out of the 3.5 square kilometers total surface area of the South China Sea. China claims a total of 3 million square kilometers or 85.7% of the waters of the South China Sea. Macclesfield Bank, which is part of the high seas, is within the enclosed waters.

Article 35 of the Hainan Province's 2014 Fishery Regulations, which took effect on January 1, 2014, mandate that foreign fishing vessels "entering the waters under the jurisdiction of this province (Hainan) to engage in fishery operations or fishery resource surveys shall secure approval from relevant departments of the State Council."

The Fishery Regulations apply to Macclesfield Bank, which is part of the high seas. Moreover, since 1999 Hainan has unilaterally imposed an annual fishing ban, from mid-May to end July, on waters in and around the Paracels, Macclesfield Bank and Scarborough Shoal. Violators of the ban face fines, confiscation of fishing equipment, and even criminal charges.

海南省实施《中华人民共和国渔业法》办法

Hainan Province's Measures to Implement the "Fisheries Law of the People's Republic of China"

时间: 2013-12-07 05:20 来源: 海南日报 作者

Time: 2013-12-07 05:20 Author: Hainan Daily

海南省实施《中华人民共和国渔业法》办法

Hainan Province's Measures to Implement the "Fisheries Law of the People's Republic of China"

1993年5月31日海南省第一届人民代表大会常务委员会第二次会议通过根据2008年7月31日海南省第四届人民代表大会常务委员会第四次会议关于修改《海南省实施〈中华人民共和国渔业法〉办法》的决定修正 2013年11月29日海南省第五届人民代表大会常务委员会第五次会议修订)

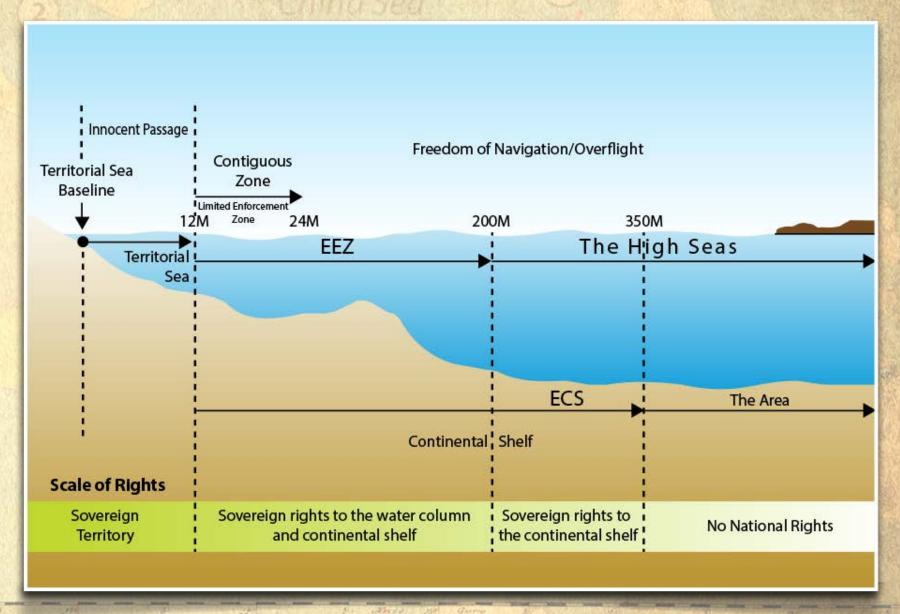
第三十五条外国人、外国渔船进入本省管辖水域进行渔业生产或者渔业资源调查活动应 当经国务院有关主管部门批准。

Article 35. Any foreigners and foreign fishing vessels entering the waters under the jurisdiction of this province to engage in fishing operations or fisheries resource surveys shall obtain the approval of the relevant administrative department of the State Council.

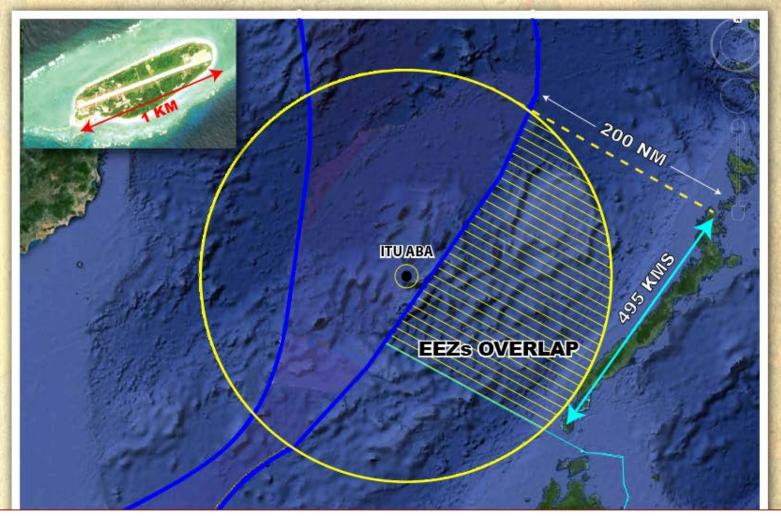
By appropriating for itself the fishery resources in the high seas of the South China Sea, China is committing a grand theft of the global commons.

All states, coastal and landlocked, are interested parties in the South China Sea dispute because China is appropriating for itself the fishery resources in the high seas.

Maritime Zones under UNCLOS



Palawan-Itu Aba EEZs Overlap



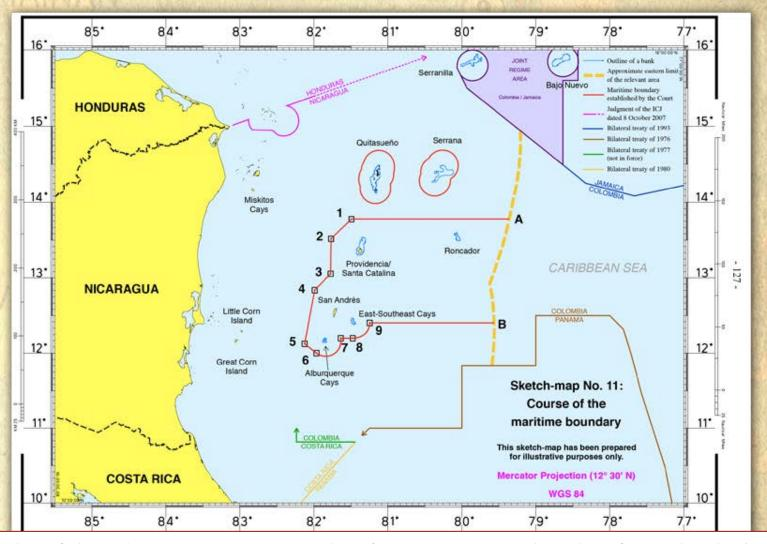
Palawan has an area of 1,464,900 hectares, and a 650 KM coast facing the West Philippine Sea, while Itu Aba has an area of 46 hectares and a 1.4 KM coast. The relevant coast for Palawan is about 495 KM, while the relevant coast for Itu Aba is about 1 KM, or a ratio of 1:495 in favor of Palawan. The relevant coast of Palawan should include Balabac Island and other nearby islands, following Nicaragua v. Colombia.

What is the overriding criterion in resolving overlapping EEZs & CSs?

The overriding criterion is the length of the opposing relevant coastlines in the overlapping maritime zones. In Nicaragua v. Colombia (ICJ Ruling, November 2012), a ratio of 1:8.2 (for every 1 KM coastline of Colombia, 8.2 KM coastline for Nicaragua) was ruled as a substantial disparity, leaving Colombia no EEZ facing Nicaragua.

In the case of Palawan and Itu Aba, the ratio of the relevant coastlines is 1:495 in favor of Palawan. This is not only substantial disparity, but also total disparity. Itu Aba cannot be given any EEZ facing Palawan.

Nicaragua v. Colombia



The lengths of the relevant coasts are 531 km for Nicaragua and 65 km for Colombia's islands (San Andres, Providencia, Sta. Catalina, Albuquerque Cays, East-South Cays, Roncador and Serrana), a ratio of approximately 1:8.2 in favor of Nicaragua.

Palawan's Coastline - More than 650 KMs

Palawan is uniquely endowed by nature with an unusually long coastline - a total of more than 650 kilometers facing the West Philippines Sea. The combined coastline of all the Spratly Islands is minuscule compared to Palawan's coastline. This makes the Philippines' legal position impregnable even if Itu Aba is declared to generate an EEZ. While the arbitral tribunal will have no jurisdiction to declare the extent of Palawan's EEZ if Itu Aba generates an EEZ, the Philippines can bring the matter to compulsory conciliation where the criterion of length of relevant coastlines will be applied.

Can a state claim historic rights to maritime zones?

Historic rights or historic title cannot be invoked to claim EEZs or CSs. The creation of the EEZ under UNCLOS, with "sovereign rights" (supreme rights) granted to the adjacent coastal state, extinguished all historic rights or claims by other states to the EEZ of a coastal state. The word "exclusive" in the term EEZ means the economic exploitation of the zone is exclusive to the adjacent coastal state. No one may exploit the natural resources in the EEZ without the express consent of the coastal state (Art. 77[3], UNCLOS).

2002 ASEAN-China Declaration of Conduct

The South China Sea dispute shall be resolved "in accordance with universally recognized principles of international law, including the 1982 UN Convention on the Law of the Sea."

China Insists on Respect for Historical Facts

After the Philippines filed in January 2013 its arbitration case against China under UNCLOS, China's Foreign Minister Wang Yi declared that the South China Sea dispute should be resolved in accordance with "historical facts and international law."

The Truth about China's "Historical Facts"

We gladly accept China's invitation to look at the historical facts. We shall examine:

- (1) China's so-called sovereignty markers in the Paracels and the Spratlys;
- (2) Ancient maps of China and the Philippines;
- (3) The Republican Constitutions of China;
- (4) Official declarations of China to the world;
- (5) The veracity of respective historical claims of China and the Philippines to Scarborough Shoal.

China's "Abundant Historical Evidence"

Chinese officials have repeatedly declared to the world that China has "abundant historical evidence" to prove its "indisputable sovereignty" over the islands and waters enclosed by the 9-dashed lines.


A noted French geographer, Francois-Xavier Bonnet, who has made an extensive research on the South China Sea dispute, exposed in a forum at the Ateneo Law School in Manila last March 27, 2015 that China actually planted its so-called "abundant historical evidence" in the Paracels and the Spratlys.

China's False Sovereignty Markers

"Several authors writing about the Chinese claim to the Paracel Islands have dated the first official Chinese expedition to these islands to 1902. However, none of these writers have been able to show any records of this expedition taking place. In fact, Chinese records show that the expedition never happened. Instead, a secret expedition took place decades later to plant false archeological evidence on the islands in order to bolster China's territorial claim. The same strategy has been applied in the Spratly islands: the sovereignty markers of 1946 had been placed, in fact, ten years later, in 1956."

François-Xavier Bonnet, ARCHEOLOGY AND PATRIOTISM: LONG TERM CHINESE STRATEGIES IN THE SOUTH CHINA SEA, Paper presented at the Southeast Asia Sea Conference, Ateneo Law Center, Makati City, March 27, 2015. François-Xavier Bonnet is a geographer and a Research Associate of the French Institute for Research on Contemporary Southeast Asia (Irasec). He has published, among others, "Geopolitics of Scarborough Shoal", Irasec's discussion paper 14, November 2012, http://www.irasec.com/ouvrage34 email: mpdbonnet@yahoo.com.

Chinese Sovereignty Markers



Steles from the Guangxu reign (1882-1902) on one of the Xisha Island Source: Thomas H. Hahn Docu-Images. http://hahn.zenfolio.com/xisha/h1D468115#h1d468115


"In June 1937, the chief of Chinese military region no. 9, Huang Qiang, was sent to the Paracels with two missions: Firstly to check reports that the Japanese were invading the islands and secondly to reassert Chinese sovereignty over them. xxx."


Huang Qiang made a Report of his June 1937 secret mission. The confidential annex to the Report was inadvertently published in 1987.

"xxx the confidential annex of this report had been published in 1987 by the Committee of Place Names of Guangdong Province in a book titled 'Compilations of References on the Names of All our Islands of Nan Hai.' This annex gives the details of the actions of Huang Qiang in the Paracels."

François-Xavier Bonnet, ARCHEOLOGY AND PATRIOTISM: LONG TERM CHINESE STRATEGIES IN THE SOUTH CHINA SEA, Paper presented at the Southeast Asia Sea Conference, Ateneo Law Center, Makati City, Mach 27, 2015.

The 1987 Book That Revealed the Confidential Annex





Compilation of References of the Names of All the South Sea Islands [Nan Hai zhu dao di ming zi liao hui bian], Guangdong Map Publishing Company [Guangdong sheng di tu chu ban she], published in 1987 by the Committee of Place Names of the Guangdong Province [Guangdong sheng di ming wei yuan hui].

Summary of Antedated Markers Planted in 1937 in the Paracels

	Island in Paracels	Date of Inscription on Marker
1.	Woody Island	1911
2.	Woody Island	1921
3.	Woody Island	1921
4.	Ling Zhou Island	1921
5.	Ling Zhou Island	1911
6.	Ling Zhou Island	1911
7.	North Island	1902
8.	North Island	1911
9.	North Island	1911
10.	North Island	1911
11.	North Island	1911
12.	North Island	1902

Summary of Antedated Markers Planted in 1956 in the Spratlys

Island in Spratlys

Date of Inscription on Marker

West York Island
 (Likas)

December 1946

2. Spratly Island

December 1946

- 見《文物》1976年第9期第9─22页。 4 文献記录

要件 民字第9号 第九区专员呈报派员会查查参群岛所得

职经六月十九日会同广东绥靖主任公署 高级参谋云振中……陆军152师副旅长叶赓 會......第九区保安司令部副司令王毅难海周 舰于木月二十日晨四时由海口起航 ……二十 三日上午十一时到西沙群岛中之林岛、石岛、 你拍于两品之东北、即登陆调查。……两岛 华无日本人居住, 复查之林岛渔民王家钦, 据云日本渔船每月常来西沙群岛三、四次。 放漁炮擂鱼, 并抢夺渔民所得而去。并云法 国战舰常至其地云。……职等乃在林岛立石 三方, 石岛立石一方(石碑录记另详), 六月 二十三日上午五时四十五分由林岛起航 人时到玲洲岛、即登岸调查一切, 并无日本 人踪迹, 乃立碑三方于该岛之北端。……下 午三时到北岛, 即登陆调查, ……并无日本 人踪迹,乃立碑六方于岛上。……六月二十四 日下午七时半返海口。虽然西沙各岛均属浅 滩、舢板不能靠岸、低无港湾以泊船只、复 无高山以蕨风浪等缺点, 但尚假人工之建设, 以弥补其缺点,则可或为国防军事上要塞也。 岛柯立石碑纪录表一份, 鸟类六包。……呈

> 第九区行政区督察专员 黄强 原国二十六年十月卅一日 101 附件:西沙群岛立碑记录表

- (1)石島藏石碑一方,于石島(对正林島) 宅桐園,即石島之南部距高岸边50英尺,人 土深一尺,该石碑刻"视察纪念大中华民国 元年立"等字。1912
- (2)林岛北便岸边(对正石岛)由藏石地 点以罗兹哥石岛之左边为N28°E, 侧石岛之 右边则为N52°E。
 - (3) 在林岛中央大路边水井之西北。距

高井边5尺处、載石碑一方、刻 "視察纪念 大中华民国十年立"等字。/ / / 2 / 1

- (4)在林岛之西南,孤魂庙仔(盾寬9英尺, 高6英尺)之后背,相距庙墙6英尺,搬石碑 一方,刻"视察纪念大中华民國十年立"。//②
- (5)在珍洲岛北端石上距岸边大石边七十五尺,距离大石东边六十二尺,藏石一方, 刻"视察纪念大中华民国十年立"等字。
- (6)在玲洲岛北端中心树下,藏石一方。 刻"视察纪念大中华民国元年立"鉴泥八寸。 (7)在玲洲岛之东北端草棚后便大石上。 距离草棚三十七英尺藏石碑一方。刻"视察纪 念大清光绪二十八年立"等字。
- (8) 在北岛之东南端小路口藏石碑一方。 到"视察纪念大清光绪二十八年立"等字。《
- (9)在北岛之东傳端南便岸边石角屋左 角、藏碑石一方、刻"视察纪念大中华民国 元年立"等字。
- (10)在北岛之南便岸边草屋前空地,截 石碑一方,刻"视察纪念大中华民国元年立" 等字。
- (11)在北岛之南便毕边草屋后,藏石碑 一方、刻"视察纪念大中华民国元年立"等 字。
- (12)在北岛之东南角对正中岛处,藏石 碑一方,刻"视察纪念大中华民国元年立" 等字。
- (13)在北岛之北岸边、戴石碑一方,刻 "视察纪念大清光绪二十八年立"等字。

5. 西沙群岛的古庙遗址 计过少分

在西沙群岛的各处岛屿上,几乎都有古庙遗存。据广东省博物馆和海南行政区文化局考古人员的调查,仅在赵述岛、北岛、南岛、水兴岛、和五岛、琛航岛、广全岛、珊瑚岛和甘泉岛即有古庙十四座,在中岛、晋岛岛、金级岛等地也有遗存。古庙大都位于岛屿的边缘地方,庙门问海。 渔风的船只载

第九区行政区督察专员 黄强 民国二十六年七月卅一日

Huang Qiang Chief of No. 9 Administrative Region 31 July 1937

XXX

Stone Tablets Erection Records on the Paracel Islands

One stone tablet can be found beside the old tree on the southern side of Shi Dao (Rocky Island) facing Lin Dao (Woody Island), which is 50 feet from shore. The tablet's base was buried at a depth of 1 foot. "Commemorating the Inspection of 1911" was carved on the tablet;

XXX

Northwest to the well near Central Road on Lin Dao (Woody Island), around 5 feet near the well, another tablet can be found with the inscription "Commemorating the Inspection of 1921";

At the southwest of Lin Dao (Woody Island), at the back of Guhun Temple (6 feet high and 9 feet wide), 6 feet from the temple wall, one tablet can be found with the inscription "Commemorating the Inspection of 1921";

75 feet near the shore of the north side of Lingzhou Dao (Lingzhou Island), 62 feet to the east of a big stone, a tablet can be found with the inscription "Commemorating the Inspection of 1921";

At the center of northern Lingzhou Dao (Lingzhou Island), a stone tablet can be found under the tree with the inscription "Commemorating the Inspection of 1911" with its base buried 8 feet into the ground;

At the back of the straw huts at the northeast of Lingzhou Dao (Lingzhou Island), 37 feet from the huts, a tablet can be found with the inscription "Commemorating the Inspection of 1911";

At one end of the road at the southeast of Bei Dao (North Island), a tablet can be found with the inscription "Commemorating the Inspection of 1902";

At the left corner of the stone house on the southern shore of southeast Bei Dao (North Island), a stone tablet can be found with the inscription "Commemorating the Inspection of 1911";

In front of the straw huts located at the southern shore of southeast Bei Dao (North Island), a stone tablet can be found with the inscription "Commemorating the Inspection of 1911";

At the back of the straw huts located on the southern shore of southeast Bei Dao (North Island), a stone tablet can be found with the inscription "Commemorating the Inspection of 1911";

At the southeastern corner of Bei Dao (North Island), facing Zhong Dao (Middle Island), a stone tablet can be found with the inscription "Commemorating the Inspection of 1911";

At the northern shore of Bei Dao (North Island), a tablet can be found with the inscription "Commemorating the Inspection of 1902".

"西月岛在太平岛的东北,距太平岛四十四海里。。。。岛上寂无人烟。。。南端有椰树数株,树旁有一石碑,刻'西月岛'三字,字甚大,笔力有劲,右旁刻'民国三十五年十二月立'十个小字。另外,在海边有石板架成之小庙一座,但已破旧不堪,上刻文字亦模糊不辨,也许是我早期渔民所建。"(第66页)

Xiyue Dao (West York Island) is located 44 nautical miles northeast of Taiping Dao (Itu Aba Island). ... No residents inhabit the island. ... Several coconut trees are located at the south side of the island. Besides trees, there is a stone tablet with the inscription "Xiyue Dao (West York Island)" in three large Chinese characters with ten smaller characters on its right with the inscription "Erected on December 1946". xxx (Page 66)

[Lecturer's Note: West York Island, called Likas Island by the Philippines, has an area of 18.6 hectares, the third largest island in the Spratlys. It is occupied by the Philippines.]

"(南威岛)岛的中央有石碑一具,刻'南威岛'三字, 旁注'民国三十五年十二月立'一行字。。。岛西另 有高丈土地庙一座,内有香炉一只,但无神象,想 因年代湮化了"。(第72页)

A stone tablet was erected at the center of Nanwei Dao (Spratly Island), with the inscription "Nanwei Dao (Spratly Island)" and "Erected on December 1946". ... Another Earth God Temple can be found in the western part of the island with only the censer (container where incense is burned) present inside. The Earth God figurine may have already eroded. (Page 72)

XXX

—见《中国南海诸群岛文献汇编之八》,张振国:《南沙行》, 1957年5月成书,台湾学生书局,1975年1月版。

Zhang Zhenguo. Trip to the Spratly Islands, written in May 1957 and published in January 1975; The 8th compilation of documents on the South China Sea Islands.

编者按:据广东省接收南沙群岛专员麦蕴瑜谈,1946年太平舰和中业舰并没有到西月岛和南威岛。据此两岛石碑可能是1956年台湾省海军巡视所立。

Editors' note: According to Mai Wenyu who was assigned by the Guangdong government to retake the Spratly Islands from the Japanese invaders, Chinese navy ships did not reach Xiyue Dao (West York Island) and Nanwei Dao (Spratly Island). Thus, stone tablets on these two islands might have been erected by the Taiwanese Navy in 1956.

Ancient Maps of China and the Philippines

Official and unofficial maps of China from 1136 during the Song Dynasty until the end of the Qing Dynasty in 1912 show that the southernmost territory of China has always been Hainan Island. Official and unofficial maps of the Philippines from 1636 until 1933 show that Scarborough Shoal has always been part of the Philippines. The first name of Scarborough Shoal is "Panacot," which appeared in the 1734 Murillo Velarde map published in Manila.

1136 AD "Hua Yi Tu"

走接十名 市份接收 地名 特别约 內工 多面文 地名 的 2、 多形面散得至 3 与 3 说 人名取普隆图及 4 十 孙 十 张 野山原 1154 BATT 14 TA 京蘇 并 特 1 21 0 II 10 II 4 II Catra Cantra # 0 0 0 0 0 # 0 # 1 0 H Carry to be Chine in her boy Through John 1137 9.D. MAY 22 833

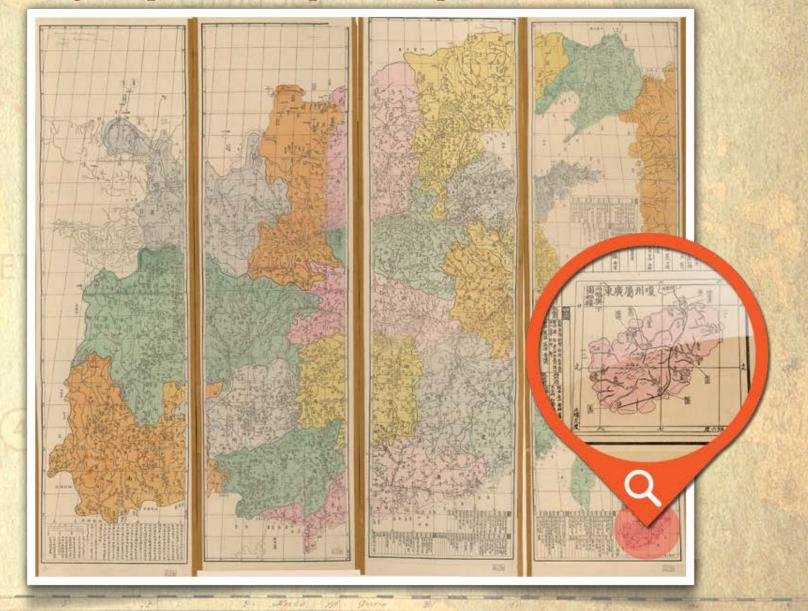
引领李田住在报车执口在前基果环

This map was engraved in stone in Fuchang in 1136 AD during the Song Dynasty. A stone rubbing of the map was published in 1903(?) in France. The stone map is entitled "Hua Yi Tu" or Map of China and the Barbarian Countries. The stone map is now in the Forest of Stone Steles Museum in Xi'an, China. This map shows Hainan Island as the southernmost territory of China. The annotations on the sides of this map are not part of the stone engraving. This digital reproduction is from the U.S. Library of Congress (Catalogue No.2002626771; Digital ID g7820 ct000284).



Published in Beijing in 1602 by the Ming Dynasty, this map is entitled "Kunyu Wanguo Quantu" or A Map of the Myriad Countries of the World. The Jesuit priest Matteo Ricci created this map upon request of the Ming Emperor Wanli. Ricci was assisted by Zhong Wentao, Li Zhizao, and other Chinese scholars. This map shows Hainan Island as the southernmost territory of China. This digital reproduction is from the U.S. Library of Congress (Catalogue No. 2010585650; Digital ID g3200 ex000006Za,b and g3200m gex00001).

1896 "Huang Chao Zhi Sheng Yu Di Quan Tu" or The Qing Empire's Complete Map of All Provinces.



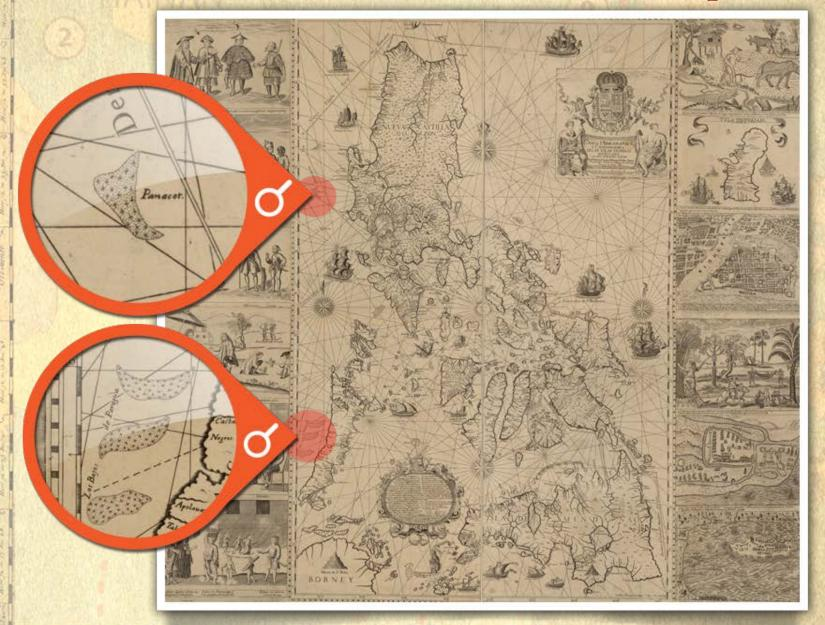
Published in 1896 in China by Guangxu Bing Shen, this map is entitled "Huang Chao Zhi Sheng Yu Di Quan Tu" or the Qing Empire's Complete Map of All Provinces. This map shows Hainan Island as the southernmost territory of China. This digital reproduction is from the U.S. Library of Congress (Catalogue No. gm71005083; Digital ID g7820 ct003428).

1636 "China Veteribus Sinarum Regio Nunc Incolis Tame Dicta."




Published in Frankfurt in 1636 by map maker Matthaus Merian, this map is entitled "China Veteribus Sinarum Regio Nunc Incolis Tame Dicta." This map shows China, Korea, Japan, Taiwan and Northern Luzon. On the western side off the coast of Central Luzon, there is an unnamed shoal below the words "P. de Mandato." The Spanish phrase "P. de Mandato" means the point of command - which implies there was a Spanish military garrison in that coastal place. The unnamed shoal off this coastal place would later be called "Panacot" by the Jesuit Pedro Murillo Velarde. This digital reproduction is from Barry Lawrence Ruderman Antique Maps, Inc. (http:// www.raremaps.com/gallery/detail/36716).

1734 Murillo Velarde Map



Published in 1734 in Manila by the Jesuit Pedro Murillo Velarde, this map is entitled "Carta Hydrographica y Chorographica de las Yslas Filipinas." This is the oldest map that gives a name to "Panacot" shoal. Panacot is the Tagalog word for threat or danger. Prior to this 1734 map, no map had ever given a name to this shoal. Scarborough Shoal had a Tagalog name 213 years before China drew its 9-dashed lines map. The Spratlys are shown on this 1734 map as "Los Bajos de Paragua," which means the shoals of Paragua. The old Spanish name of Palawan is Paragua. The Murillo Velarde map itself names two Filipinos, Francisco Suarez who drew the map and Nicolas dela Cruz Bagay who engraved it. This map is considered the "mother of all Philippine maps." This digital reproduction is from the U.S. Library of Congress (Catalogue No. 2013585226; Digital ID g8060 ct003137).

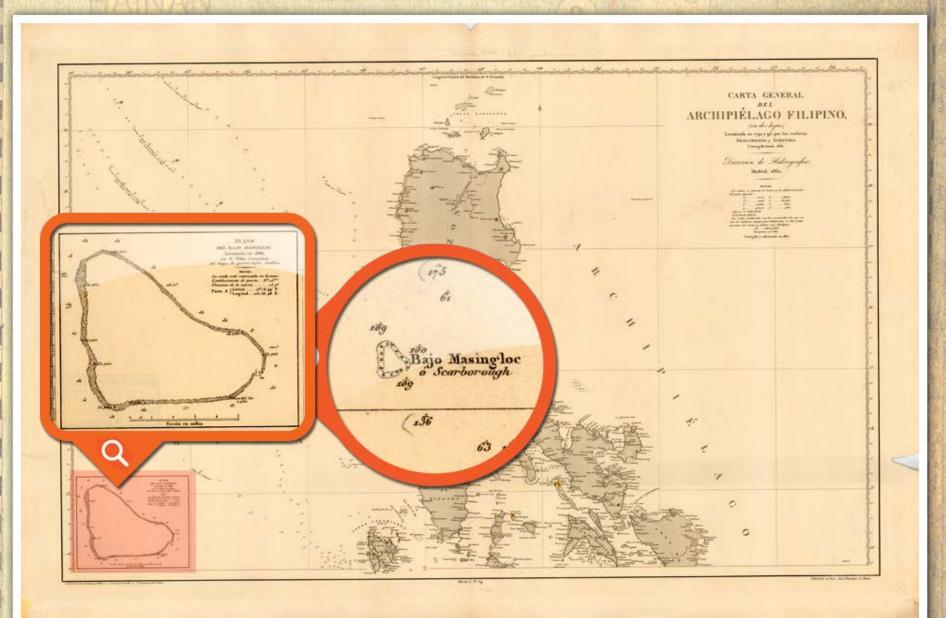
1792 "Plano de la Navigacion" Bajo de Masinloc



This is the route of the navigation taken by Alessandro Malaspina when he surveyed Scarborough Shoal on 4 May 1792 aboard the *Sta. Lucia*. In his Journal, Malaspina wrote: "On (this shoal) Spanish and foreign ships have been lost."

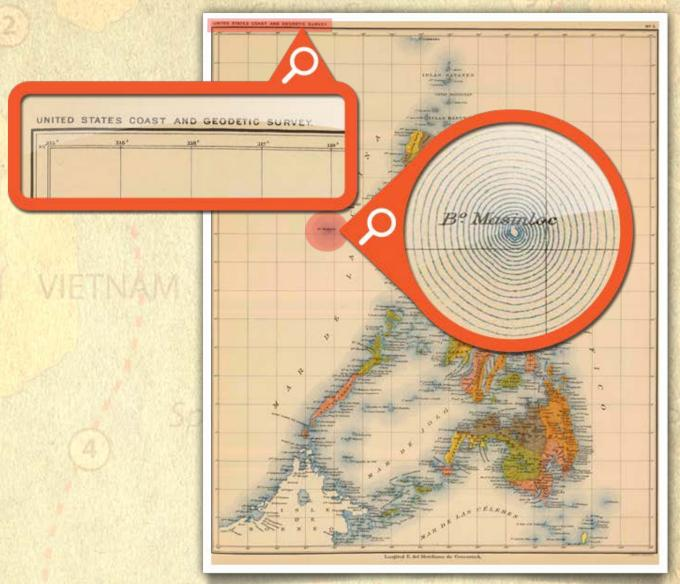
Published in Madrid by the Direccion de Hidrografica from the surveys of the Malaspina Expedition, this 1792 chart (plano de la navigacion) is the route of the navigation taken by Alessandro Malaspina's ship Sta. Lucia when Malaspina surveyed what the chart states as "Bajo Masinloc o Scarborough." On May 4, 1792, the day he surveyed Bajo Masinloc, Alessandro Malaspina wrote in his Journal "on (this shoal) Spanish and foreign ships have been lost." This digital reproduction is from the archives of the Museo Naval de Madrid, copied by the Philippine Embassy in Madrid.

1867 "Carta General del Archipielago Filipino"



Published in 1867 in Madrid by the Direccion de Hidrograpfica, this map is entitled "Carta General del Archipielago Filipino." This map shows "Bajo Masingloc o Scarborough." There is an inset of Scarborough shoal (1866 map of Commander Wilds) on the lower left side of the map. This digital reproduction is from the archives of the Museo Naval de Madrid, copied by the Philippine Embassy in Madrid.

1899 "Islas Filipinas, Mapa General Observatorio de Manila."



Published in 1899 in Washington, D.C. by the U.S. Coast and Geodetic Survey.

Published in 1899 in Washington, D.C. by the Jesuit Jose P. Algue and the U.S. Coast and Geodetic Survey, this map is entitled "Islas Filipinas - Mapa General - Observatorio de Manila." The map shows "B. Masinloc." This digital reproduction is from the Atlas de Filipinas, Internet Archive, Ohio State University Library, (https://archive.org/details/ Atlas De Filipinas Collección De 30 Mapas Trabajados PorDelineantes; ark:/13960/t2d804v8j).

1933 "Philippine Islands" Scarborough Shoal Published at Manil Pl Apr. 1933 BY THE U.S. COAST ALL SODETIC SURVEY

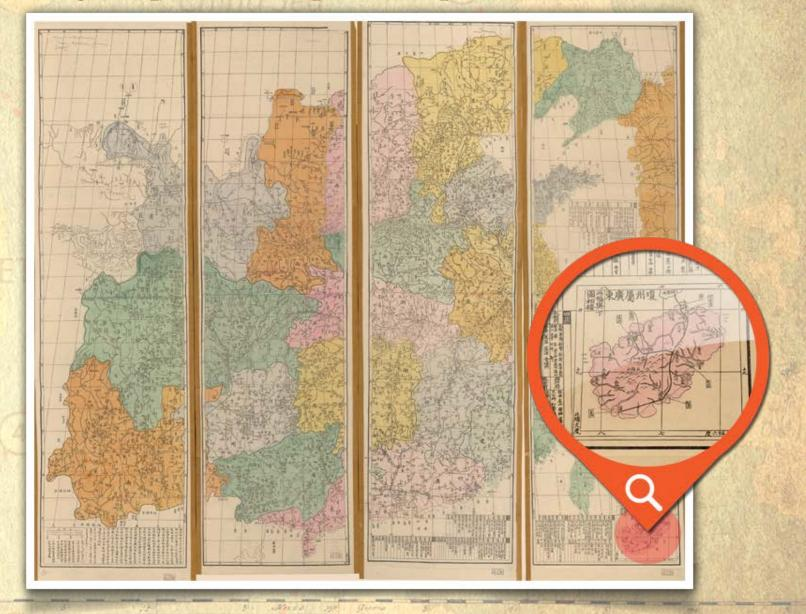
Published in 1933 in Manila and reissued in 1940 in Washington, D.C. by the U.S. Coast and Geodetic Survey, this map is entitled "Philippine Islands." The map shows "Scarborough" shoal with depth soundings. This digital reproduction is from the U.S. Library of Congress (Catalogue No. 2011592026, Digital ID g8061p ct003542).

When the Qing Dynasty ended in 1912, the Chinese republicans led by Dr. Sun Yat Sen established the Republic of China. The following provisions of five (5) Constitutions of the Republic of China state:

Constitution of 1912

Article 3, Chapter 1, of the Provisional Constitution of the Republic of China of March 11, 1912 states: "The territory of the Republic of China is composed of 22 provinces, Inner and Outer Mongolia, Tibet and Qinghai." As we have seen in the 1896 map of the Qing Dynasty, one of the 22 provinces is Guangdong, which includes Hainan Island as the southernmost territory of China.

1896 "Huang Chao Zhi Sheng Yu Di Quan Tu" or The Qing Empire's Complete Map of All Provinces



Constitution of 1914

Article 3, Chapter 1 of the Constitution of the Republic of China of May 1, 1914 states: "The territory of the Republic of China continues to be the territory of the former empire." The editorial comment in the Regulations of the Republic of China Concerning Rule over Tibet (1999) explains the words "former empire" as "referring to the Qing Dynasty."

Regulations of the Republic of China Concerning Rule Over Tibet Compiled by China National Center for Tibetan Studies China No.2 History Archives China Intercontinental Press

"Former empire" means the Qing Dynasty Page 3 of the Regulations state:

The Provincial Constitution of the Republic of China issued on May 1,1914 stipulated: "The territory of the Republic of China continues to be the territory of the former empire (referring to the Qing Dynasty--Ed.)"; Republic

The Provincial Constitution of the Republic of China issued on May 1. 1914 stipulated: "The territory of the Republic of China continues to be the territory of the former empire (referring to the Qing Dynasty-Ed.)"; "People of the Republic of China, irrespective of race, class and religion, are equal in law."

Constitutions of 1924, 1937 and 1946

Article 3, Chapter 2, of the Constitution of the Republic of China of October 10, 1924 states: "The territory of the Republic of China continues to be the traditional territory."

The Constitution of the Republic of China of January 1, 1937 states: "The territory of the Republic of China continues to be the territory it owned in the past."

Article 4, Chapter 1 of the Constitution of the Republic of China of December 25, 1946 states: "The territory of the Republic of China shall be that encompassed by its traditional boundaries."

All these constitutional provisions are from an official publication of the People's Republic of China entitled Regulations of the Republic of China Concerning Rule Over Tibet (China No. 2 History Archives, China International Press, January 1, 1999).

As late as 1932, China has been telling the world that its southernmost border was Hainan Island, but that Hainan Island included the Paracels. In a Note Verbale to the French Government on September 29, 1932 protesting the French occupation of the Paracels, the Chinese Government officially declared:

"Note of 29 September 1932 from the Legation of the Chinese Republic in France to the Ministry of Foreign Affairs, Paris

On the instructions of its Government, the Legation of the Chinese Republic in France has the honor to transmit its Government's reply to the Foreign Ministry's Note of 4 January 1932 on the subject of the Paracel Islands."

XXXX

"xxx The eastern group is called the Amphitrites and the western group the Crescent. These groups lie 145 nautical miles from Hainan Island, and form the southernmost part of Chinese territory." (Emphasis supplied)

XXX [Source: Sovereignty over the Paracel and Spratly Islands, Monique Chemelier-Gendreau, Annex 10, Kluwer Law International, 2000]

1933 "Zhonghua Min Guo Fen Sheng Xin Tu"



Despite Chinese maps that appeared in the 1930s and 1940s showing the Paracels as part of China, China's Republican Constitutions of 1937 and 1946 still declared that its territory remained the same as the territory of the former empire.

Scarborough Shoal



In China's Manila Embassy website, China claims Scarborough Shoal because the shoal is allegedly the *Nanhai* Island that Guo Shoujing visited in 1279 and where he erected an astronomical observatory. The website states:

"Huangyan Island was first discovered and drew (sic) into China's map in China's Yuan Dynasty (1271-1368 AD). In 1279, Chinese astronomer Guo Shoujing performed surveying of the seas around China for Kublai Khan, and Huangyan Island was chosen as the point in the South China Sea." (Emphasis supplied)

Screenshot from China's Manila Embassy Website



Huangyan Island was first discovered and drew into China's map in China's Yuan Dynasty(1271-1368AD). In 1279, Chinese astronomer Guo Shoujing performed surveying of the seas around China for Kublai Khan, and Huangyan Island was chosen as the point in the South China Sea.

1. It is China who first discovered Huangyan Island, gave it the

cluded it into its territory, and exercised juristiction over it.

Huangyan Island was first discovered and drew into China's map in China's Yuan Dynasty (1271-1368AD). In 1279, Chinese astronomer Guo Shoujing performed surveying of the seas around China for Kublai Khan, and Huangyan Island was chosen as the point in the South China Sea.

However, in a document entitled China's Sovereignty Over Xisha and Zhongsha Islands Is Indisputable issued on January 30, 1980, China's Ministry of Foreign Affairs officially declared that the Nanhai island that Guo Shoujing visited in 1279 was in Xisha or what is internationally called the Paracels, a group of islands more than 380 NM from Scarborough Shoal. China issued this official document to bolster its claim to the Paracels to counter Vietnam's strong historical claims to the same islands. This Chinese official document, published in Beijing Review, Issue No. 7 dated February 18, 1980, states:

BEIJING REVIEW

此京周教


OF
NEWS AND VIEWS

China's Indisputable Sovereignty Over Xisha And Nansha Islands

China's Indisputable Sovereignty Over Xisha And Nansha Islands

Make Every Day Count In the 80s

Mounting Tension on Kampuchean-Thai Border



"Early in the Yuan Dynasty, an astronomical observation was carried out at 27 places throughout the country. xxx According to the official History of the Yuan Dynasty, Nanhai, Gou's observation point, was "to the south of Zhuya" and "the result of the survey showed that the latitude of Nanhai is 15°N." The astronomical observation point Nanhai was today's Xisha Islands. It shows that Xisha Islands were within the bounds of China at the time of the Yuan dynasty." (Emphasis supplied)

Gou Shoujing built 27 astronomical observatories, 26 on the mainland and one on an island in the South Sea (Nanhai). China cannot now claim that Scarborough Shoal is the South Sea island that Guo Shoujing visited in 1279 because China had already declared in 1980 that Gou Shoujing visited the Paracels where he erected the astronomical observatory. Besides, the massive astronomical observatories that Guo Shoujing erected in other places in China could not possibly fit on the tiny rocks of Scarborough Shoal.

Gaocheng Observatory



This 12.6 meter high stone observatory in Henan Province is the only extant astronomical observatory among the 27 that Guo Shoujing built during the Yuan Dynasty.



South Rock, the biggest rock on Scarborough Shoal, is just 1.2 meters above water at high tide, and not more than 6 to 10 people could stand on it. To be operated, the observatories of Guo Shoujing have to be manned everyday since measurements have to be taken everyday. It is physically impossible to erect, or operate, such an observatory on Scarborough Shoal.



Taiwan's President Ma Ying-jeou Statement

In September 2014, Taiwan's President Ma Ying-jeou, who belongs to the Kuomintang Party, which controlled the Chinese mainland government in 1947 that adopted the 9-dashed lines, clarified the extent of China's claim under the lines.

President Ma declared that the claim was limited only to the islands and their adjacent 3 NM (now 12 NM) territorial sea. President Ma unequivocally stated that there were "no other so-called claims to sea regions."

This express clarification from Taiwan directly contradicts China's claim that China has "indisputable sovereignty" over all the waters enclosed within the 9-dashed lines.

The Original 1947
9-dashed Lines Map of China
Entitled "Location Map of
the South Sea Islands"

The title of the map indicates a claim to the islands, not the sea. China calls the South China Sea Nanhai or South Sea. European navigators gave the name South China Sea.



Mentioned as Zhongsha Island's features were: Pygmy Shoal (Biwei Ansha), Engeria Bank (Yinji Tan), Learmonth Shoal (Jimeng Ansah), Paibo Ansha, Paihong Ansha, and Bengu Ansha. Huangyan Island (Scarborough Shoal) or its second name Minzhu Jiao is not mentioned.

President Ma Ying-jeou: A Law of the Sea Scholar

In an October 21, 2014 interview with the New York Times, President Ma, who earned an S.J.D. from Harvard University with specialty in the Law of the Sea, stated:

"There is a basic principle in the Law of the Sea, that land dominates the sea. Thus marine claims begin with land; however, even if it is logically this way, when resolving disputes, it is not impossible to first resolve resource development issues. xxx."

What is the legal basis of the Philippines' claim to Scarborough Shoal

The 1898 Treaty of Paris between Spain and the United States drew a rectangular line wherein Spain ceded to the United States all of Spain's territories found within the treaty lines. Scarborough Shoal is outside the treaty lines. Scarborough Shoal lies outside of the treaty lines.

However, two years later, in the 1900 Treaty of Washington, Spain clarified that it had also relinquished to the United States "all title and claim of title, which (Spain) may have had at the time of the conclusion of the Treaty of Peace of Paris, to any and all islands belonging to the Philippine Archipelago, lying outside the lines" of the Treaty of Paris. Thus, Spain ceded Scarborough Shoal to the United States under the 1900 Treaty of Washington (Treaty between Spain and the United States for Cession of Outlying Islands of the Philippines, signed November 7, 1900.).

In 1938 the U.S. Had Already Determined Scarborough Shoal Is Part of Philippine Territory

When the issue of whether Scarborough Shoal forms part of Philippine territory, Secretary Cordell Hull of the U.S. State Department stated in his Memorandum of July 27, 1938 to Harry Woodring, Secretary of War:

Because of the absence of other claims, the shoal should be regarded as included among the islands ceded to the United States by the American-Spanish Treaty of November 7, 1900*... In the absence of evidence of a superior claim to Scarborough Shoal by any other government, the Department of State would interpose no objection to the proposal of the Commonwealth Government to study the possibilities of the shoal as an aid to air and ocean navigation.

*Treaty of Washington; boldfacing supplied.

Source: A CNA Occasional Paper, Philippine Claims in the South China Sea: A Legal Analysis, Mark E. Rosen, JD, LLM [citing François-Xavier Bonnet, The Geopolitics of Scarborough Shoal, available at www.irasec.com.] (2014)

China's Core Objection to the Arbitration

"xxx even assuming that the subject-matter of the arbitration did concern the interpretation or application of the Convention, it has been excluded by the 2006 declaration filed by China under Article 298 of the Convention, due to its being an integral part of the dispute of maritime delimitation between the two States."

China correctly states that the exclusion arising from its 2006 declaration under the opt out clause [Article 298(1)(a)(i), UNCLOS] refers to a "dispute of maritime delimitation between the two States."

Article 298(1)(a)(i) allows exclusion from compulsory arbitration of "disputes concerning the interpretation or application of Articles 15, 74 and 83 relating to sea boundary delimitations."

Article 15 - Delimitation of the territorial sea between States with opposite or adjacent coasts

Article 74 - Delimitation of the exclusive economic zone between States with opposite or adjacent coasts

Article 83 - Delimitation of the continental shelf between States with opposite or adjacent coasts

China does not claim that the waters enclosed by the 9dashed lines are its territorial sea, EEZ or CS. The 9dashed lines are not measured from baselines along China's coast, and hence the 9-dashed lines cannot possibly delineate China's territorial sea, EEZ or CS. There is no overlapping TS, EEZ or CS between China's 9-dashed lines waters and the Philippines' TS, EEZ or CS that could be subject of the opt out clause under Article 298(1)(a) of UNCLOS.

In fact, China claims the waters enclosed by the 9-dashed lines as "sui generis" waters, admitting that these waters are neither territorial, EEZ nor CS waters.

Article 309 of UNCLOS mandates that "no reservations or exceptions may be made to this Convention unless expressly permitted by other articles of this Convention."

Article 310 states that declarations or statements made by a state upon signing or ratification of the Convention cannot "modify the legal effect of the provisions of this Convention in their application to that State."

Convergence of Interpretation of 9-dashed Lines and UNCLOS

The Philippines, Vietnam, Malaysia and Indonesia have now all questioned the validity of China's 9-dashed lines claim to all the waters enclosed by the lines.

Taiwan has clarified that the 9-dashed lines are a claim to the islands and their territorial seas, not a claim to the entire waters enclosed by the lines.

The United States asserts that only naturally-formed islands, not artificial islands reclaimed from submerged areas, are entitled to a territorial sea and territorial airspace. Of course, the United States still does not take sides in the territorial disputes over naturally formed islands.

China is now isolated in its claim that it has indisputable sovereignty to all the waters enclosed by the 9-dashed lines.

The next step is for the Philippines, Vietnam, Malaysia, Indonesia, Taiwan, the United States and other countries to identify the geologic features in the Spratlys that generate a territorial sea. All the waters outside the territorial seas are open to freedom of navigation and overflight, not subject to the sovereignty of any state.

Resolution of Maritime Disputes Among UNCLOS-Abiding Claimants

- 1. The Philippines, Vietnam, Malaysia and Brunei should clarify that in accordance with UNCLOS, none of the geologic features in the Spratlys generates an EEZ. Taiwan can join in this clarification. This will reduce the area of maritime dispute to the 12 NM territorial sea surrounding the geologic features above water at high tide.
- 2. The Philippines and Malaysia should delimit their adjoining EEZs emanating from Sabah and Palawan, both facing the South China Sea.
- 3. The Philippines, Malaysia and Vietnam should delimit their ECS in the Spratlys.
- 4. The Philippines and Taiwan should conclude a fisheries agreement delimiting their fishing boundary line, similar to the Japan-Taiwan fisheries agreement.*

^{*}China and Taiwan have signed 21 agreements, ranging from mutual judicial assistance, economic cooperation to direct flights.

Why is it important to apply UNCLOS to the South China Sea dispute?

If UNCLOS does not apply to the South China Sea dispute, as when China's 9-dashed lines are allowed to gobble up the EEZs of coastal states as well as the high seas, then UNCLOS, the constitution for the oceans and seas, cannot also apply to any maritime dispute in the rest of the oceans and seas of our planet. It will be the beginning of the end for UNCLOS. The rule of the naval canon will prevail in the oceans and seas of our planet, no longer the rule of law. There will be a naval arms race among coastal countries.

The Free Sea versus the Closed Sea

In 1609, Hugo Grotius published Mare Liberum or the Free Sea. Grotius argued that the oceans and seas belong to all mankind. Grotius articulated the position of the Netherlands. Years later, in rejoinder, John Selden wrote Mare Clausum or the Closed Sea. Selden argued that the oceans and seas are subject to appropriation and ownership by sovereign states. Selden articulated the position of England, Spain and Portugal, the naval powers of that bygone era. For over a century these two opposing ideas battled for the hearts and minds of the world. Grotius won that great battle and his idea became the foundation of the modern Law of the Sea.

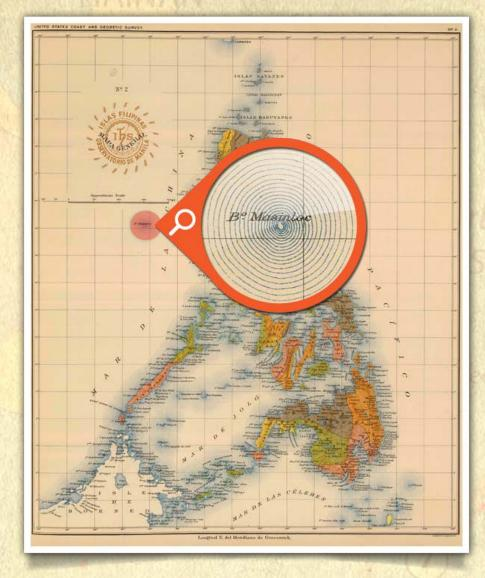
The Free Sea versus the Closed Sea Redux

Today, China has revived John Selden's argument that a state can appropriate as its own sovereign waters an entire or almost an entire sea. At bottom, this is the core issue before the UNCLOS tribunal hearing the Philippines' arbitration case against China. If China's 9-dashed lines claim is allowed to stand, it will be a direct attack on the Grotian foundation of the Law of the Sea. The settled principles on freedom of navigation, freedom of overflight, freedom to fish in the high seas, the right of coastal states to exclusive economic zones, and the common heritage of mankind, will all be in peril.

The Grotian Question

Will the world community allow a single state to re-write the Law of the Sea, so it can exercise indisputable sovereignty to almost an entire sea, subject the high seas to its sovereign jurisdiction, and seize large areas of other coastal states' EEZs, which are their legal maritime entitlements under UNCLOS?

AINIAN SOUTH



End

